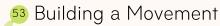
ELEMENTS

ROW's Element Committees provide action-oriented expertise and resources to waterway efforts.

AESTHETICS



This committee recognizes the need to expand its reach beyond traditional ROW focus areas to have maximum impacts.



As part of this shift, the committee is being renamed from Aesthetics to Arts & Culture to be inclusive of all art forms.

CONNECTIVITY

54 Waterway Access

This committee is expanding its focus to include river waterway access and recreation.

ECONOMICS



This committee has provided two free technical assistance sessions to Canal partner Tear Down the Walls, and Pleasant Run partner My Christian Park for development along these waterways.

Development Happy Hour

This August 22nd event will bring representatives to the table for casual conversations with development experts.

FDUCATION

Workshops

This committee is developing educational waterway programming for both educators and the public.

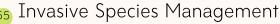
Signage Taskforce

This collaboration between Connectivity and Education catalyzed the Waterway Wayfinding and Educational Signage Initiative. See specific signs on map by referencing front page.

ECOLOGY

Invasive Guide Toolkit

This committee developed and launched ROW's Residential Invasive Species Removal Guide campaign including website, video, how-to cards, and In The Know With ROW event.



Members of this committee were instrumental in holding the first Indy Weed Wrangle at Graham Martin and Eagle Creek Parks and are planning an upcoming event in Riverside Park.

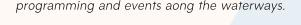


This committee is re-started and re-energized, building the committee itself and seeking new members, with a plan to create yearlong programming and events aong the waterways.

* Not site-specific and so not denoted on map.

WELL-BEING











Reconnecting to Our Waterways (ROW) is a collective impact initiative that works to improve the quality of all life and the environment along Indianapolis waterways. Please use this guide and map to explore ROW projects in the White River watershed.

PARTNERSHIPS

1 Homeowner Guide and Bus Tours

The All Things Water guide advises Indianapolis Neighborhood Housing Partnership homeowners on utilities, water use, and pollution.

White River Vision Plan Launch

ROW and City partners organized a leadership float and kick-off concert celebrating the plan's release.

Demonstration Dye Garden

Indianapolis Art Center has planted a garden of native plants for use by Center artists and students. with access to the community for enjoyment.

Holliday Park Sustainable Trail

Indiana Wildlife Federation is restoring habitat and creating educational signage for this accessible site along the White River.

Clear Choices Clean Water

* ROW partners with White River Alliance to promote Clear Choices Clean Water pledges through postcards, kids activities, and seed packets.

EVENTS

* Quarterly Socials

Day of the Deadheading

Participants collected seeds from dormant native plants for home use along the White River.

Waterway Trivia Night

ROW members and neighbors worked together to answer questions about our waterways.

In The Know With ROW

Crowdfunding 101

Waterway members shared crowdfunding successes for waterway efforts.

Invasive and Native Plants

Launched Residential Invasive Species Removal Toolkit with trainings from partners.

SIGNAGE

Central Canal

- Urban Water System
- Stormwater and Rain Gardens Carpenter Bees
- Our Drinking Water

Fall Creek

Nickel Plate Road and Indiana State Fair Train

Marshall "Major" Taylor

Little Eagle Creek

Neighborhood Growth Along Our Waterways

Watershed | Cuenca

Poque's Run

- Spades Park Bird Sanctuary
- Feast of Lanterns
- Pogue's Run Trail Directory
- Pogue's Run Tunnel

White River

Urban Wilderness Trail (UWT): Fall Creek Zone

UWT: Forest Loop Zone

UWT: River Grassland Zone

UWT: Graham Martin Park Zone

21 UWT: Lilly ARBOR Zone

* Not site-specific and so not denoted on map.







ROW's Waterway Committees develop community-based projects and initiatives to improve Indy's waterways

CENTRAL CANAL



Community Fishing Initiative

This project brings together direct access to fishing licenses, food safety education, and environmental justice visioning, kicking off August 25th with a Fish Fry.



Habitat Restoration

Groundwork Indy has installed rain gardens at Ignite Achievement Academy and School 63, with a Canal Towpath trailhead rain garden



The Learning Tree has weatherized and prepared art for installation along the Canal and in the neighborhood.

Swimming Lessons

Committee worked with Indy Parks to establish free swimming lessons, including transportation, with recruitment from local schools.

Public Art and Connectivity

This partnership with The daVinci Pursuit is planning large-scale artworks to create places along the Canal, enhance new trails, and increase connection with Riverside Park.

FALL CREEK



Reverend Charles Williams Park

Fall Creek is supporting and bringing connections and resources to Reverend Charles Williams Park Advisory Board's efforts to activate and advocate for the construction of this Crosstown neighborhood destination.



Watershed Plan

Partnerships are in the works with to update Fall Creek's Watershed Management Plan in order to be eligible funds to implement green infrastructure solutions.

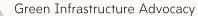


Urban Orchard

This Keep Indianapolis Beautiful (KIB)-led project brought native fruiting trees to the banks of the waterway.



Partnering with Kheprw Institute, the committee hosted a rain barrel workshop at a local basketball tournament and community event.

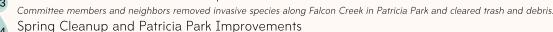


Fall Creek members are exploring partnerships with anchor institutions to implement green infrastructure solutions.

LITTLE EAGLE CREEK

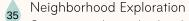


Fall Invasive Removal and Cleanup

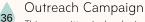




Neighbors worked with committee members to clear trash, spread mulch for the playground, and refresh the creekside shelter.



Committee members explored residential and commercial areas along Little Eagle Creek, meeting new neighbors along the way.



This committee is developing recruitment materials to deploy along with promotion of upcoming events in both English and Spanish.



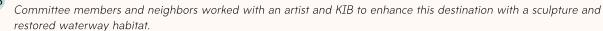
Spring Festival

This project in collaboration with International Marketplace will include cleanup, waterway and environmental education, art-making, music, and food in the Eagledale neighborhood.

PLEASANT RUN



Prospect Falls Art and Native Plantings





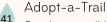
Wind and Water Festival

Partner SENSE Charter School organized a fun event highlighting Pleasant Run, with the main attraction being a rubber duck race on the waterway.



Spruce Bridge Destination

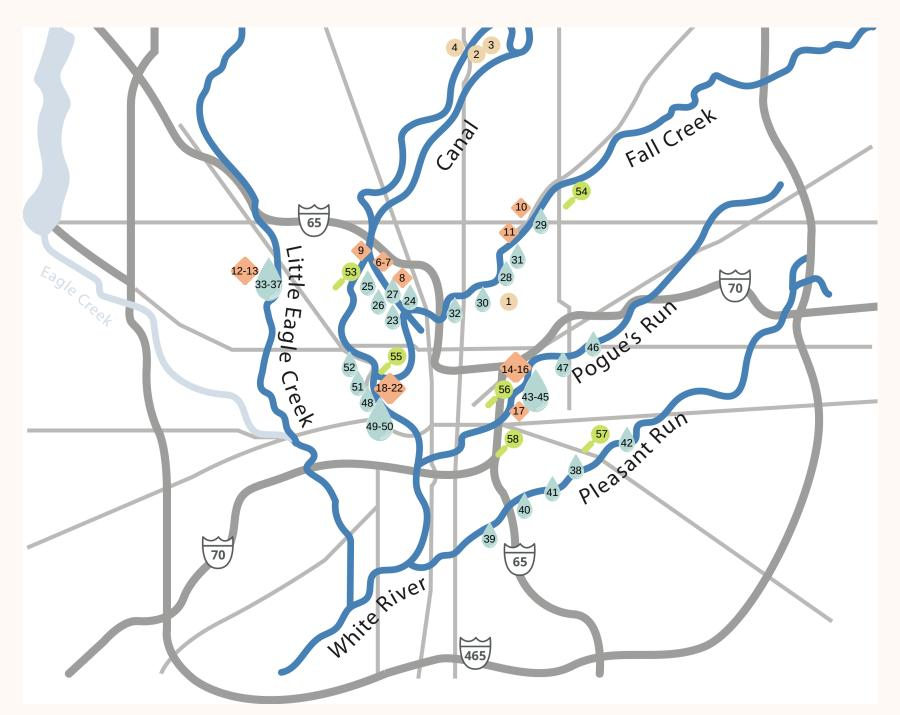
After community planning and fundraising, this destination will boast two beautiful plazas and a large sculpture.



Resident, small business, and anchor institution involvement is all part of this pilot trail maintenance project.

Reclamation Initiative

Christian Park is starting small, but dreaming big with invasive cleanup, native plantings, and a meditation destination installed later this Summer.



POGUE'S RUN



Photo Contest

Youth and adults took photos of the waterway and surrounding green spaces for Near Eastside prizes.



First Friday Exhibition

This exhibit will allow the Poque's Run community to see the waterway through the eyes of their neighbors.



Citizen Science Adventure

Participants tested water quality in Pogue's Run at Spades Park. Citizen Science Team Development



Regular data collection outings will be conducted by small teams of citizen scientists at multiple Pogue's Run sites.



Nowland Avenue Bridge Partnership

Pathways Over Pogue's, Cummins, the City, & Indianapolis Parks Foundation have contracted with RQAW for the design phase of restoring this historic Luten bridge along the future Pogue's Run Trail.

WHITE RIVER

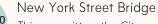


A Rising Tide

This unique mobile, non-invasive arts district brings diverse performances to intimate pop-up venues using both all-terrain and floating stages.

Stairs to the River

This project involves clearing invasives to create river viewsheds, planting native species, and extending accessibility at a site along the Urban Wilderness Trail.



This committee, the City, and local firm Near West 21 partnered to install colorful LED lights for celebrating Indy's events and the Near West community.

Butterfly Trail and Gateways

A series of native pollinator gardens is bringing wildlife and beauty to Near West communities.

Give Adventure at School 63

52 Department of Natural Resources and Groundwork Indy are restoring waterway habitat and teaching stewardship and green infrastructure knowledge.